

Northampton International Academy Geography Curriculum Overview

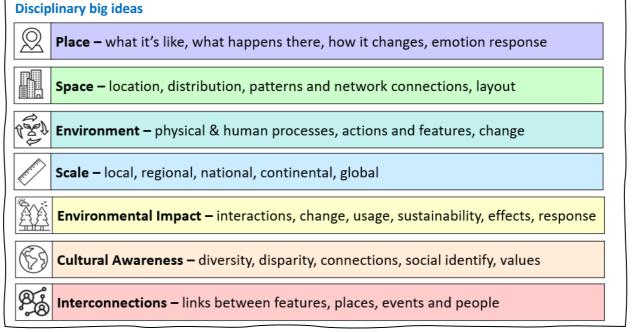


Why Teach Geography?

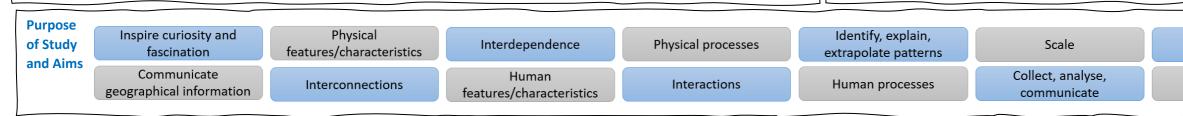
We believe that Geography will raise awareness of learning about human, physical and environmental topics on a local, national, and global scale. Learners will learn about their planet outside of the classroom, assessing the spatial and temporal factors that have shaped it and the impacts this has on their lives and in turn, the impact they have on it. It is our intention that our Geography curriculum will:

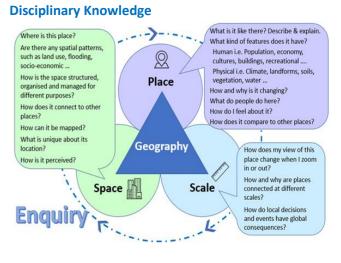
- Help learners to raise and answer questions about the physical landscape, how humans live and the impacts that we have.
- Enable learners to think critically about the impact human activity has on the natural landscape and human-made environments.
- Spark learners' curiosity about the world around them.
- Help learners to become knowledgeable citizens, concerned about the future of our planet through the connections that exist between people and place.

Teacher, Meteorologist.



Learning for Life and Careers				Substantive Big Ideas		
Employability Skills		esearch, analysis, evaluation, cre , critical thinking, justification, t	eativity, leadership, organisation, eamwork, presentation skills,	Locational Knowledge	ØFE	
Linking the Curriculum to Caree		ject via the teaching of skills and ters progress through the curric		HAM		
	Planner, Architect and Cor			Place Knowledge		U d
Examples of Qualification Pathv	to many different career p	athways. Learners with a qualif	-			Ρ
	links closely to other subje Sociology, Criminology and	vable due to the varied topics the ects taught at NIA including Mat d Health and Social Care. Examp nalyst, Cabin Crew and many mo	hs, Biology, Computer Science, les of career pathways are: Town	Human and Physical Geography		St at G ri
Research and Development	Environment and Society	Business	Leisure and Culture	Skills and Fieldwork		G
Cartographer, GIS Analyst, Lecturer, Data Analyst,	Architect, Town Planner, Infrastructure Developer,	Manager, Sustainability Officer, Human Resources,	Wildlife Photographer, Cabin Crew, Travel Rep, Air Traffic			in ev
Geospatial Analyst,	Emergency Responder,	Data Analyst, Logistics	Controller, Events Planner,			
Meteorologist, Climatologist, Environmental Scientist.	Politician/Government, Aid Worker, Conservationist,	Planner, Public Relations, Consultant.	Travel Consultant, Media Researcher, Expedition			
Environmental Scientist.	Marine Biologist, Charity		Leader.			
	Worker, Waste Management					
	Officer, Transport Planner, Humanitarian responder,					






Developing contextual knowledge of the location of globally significant places.

Understanding Geographical similarities and differences through the study of Human and Physical Geography.

Studies of trade, resources, settlements, agriculture, etc and the processes that create Geographical phenomena such as earthquakes, rivers, volcanoes etc.

Geographical enquiry and the application of skills in observing, collecting, analysing, presenting and evaluating Geographical information.



Interpretation of data and sources

Spatial Variation

Understand similarities and differences



Northampton International Academy Secondary Geography Curriculum Map



Developing contextual knowledge of the location of globally significant places. Studies of trade, resources, settlements, agriculture, etc and the Human and Physical milarities and differences through th Place Knowledge processes that create Geographical phenomena such as Skil Locational Knowledge study of Human and Physical Geography arthquakes, rivers, volcanoes etc. Year 10 Year 9 Year 11 Year 12 Year 7 Year 8 **Rivers Climate Change Geomorphological Hazards** Living in the UK Today People of the Planet Paper 1 and 2 The water cycle What are resources? Earth's structure Upland, Lowland and Glaciated What is an Ecosystem? Water and Car The drainage basin How has the Earth's temperature Where and why do tectonic Environments Climate, location and plant/animal Global System Shaping the landscape changed over time? hazards happen? Geomorphic Processes adaptations for various biomes Governance Autumn Flooding Greenhouse effect and climate Case study - earthquake River Systems and Landform Nutrient cycling River management change Deggs model/ Parks model Development Case Study - The Peruvian Amazon Case study – The Ganges Impacts of climate change Case study – tsunami Case Study – The River Wye Rainforest Case study – Australian bush fires Mitigating earthquakes Case Study – The Andros Barrier How can we tackle climate Reef Volcanoes change? Case study - volcano **Cold Environments Meteorological Hazards** Living in the UK Today People of the Planet Water and Ca Coasts Glaciers and the Ice Age What is the coast? How do tropical storms River Systems and Landform Nutrient cycling **Global System** Development (continued) Formation of glaciers How waves are formed happen? Case Study - The Peruvian Amazon Governance Shaping the landscape Processes - erosion, Case study - tropical storm Case Study – The River Wye Rainforest **Depositional landforms** transportation and deposition Flooding Coastal Systems and Landform Case Study – The Andros Barrier Autumn Erosional landforms **Erosional landforms** Case study – floods Development Reef Do glaciers matter? Depositional landforms Case Study – The North Norfolk Droughts Antarctica Tourism Case study - droughts Coastline Svalbard Coastal management Russia Case study- Lyme Regis Case study – The Maldives Africa India **Urban and Rural** Living in the UK Today People of the Planet Changing Place Environments Introduction to Africa Introduction to India **Population Structure Development Indicators Coastal Syster** Countries and biomes India's climate What is a settlement? **Ageing Population** Types of aid in Africa What is India's landscape like? Settlement functions Migration Uneven Development Measuring development India's population The Cycle of Urbanisation Site and situation Case Study – Ethiopia Spring Comparing development Urban Challenges and Changing India Why do settlements change Global urbanisation rates data TNCs over time? Management Case Study - Mumbai Case Study - Birmingham Uneven development The Burgess model Tourism in India Development projects in India

	R CH		CE CELL SC		ADEMY	ALL AND		A KARLER MT	
Is and Fieldwork Geographical enquiry and the application of skills in observing, collecting, analysing, presenting and evaluating Geographical information.									
				Year 13					
2				Paper 1 a	and 2				
	rbon Cycles Hazards Is and Global Population and the Environment								
where C -									
arbon Cycl	les			Hazards					
ns and Global				Populatio Environn		he			
			1						
ces				Revision					
ms and La	nd	scapes							

Spring 2	Africa Case study - Introduction to Kenya What is life like in Kenya? Tourism in Kenya – Maasai Mara	Development What is development? How do countries develo Development indicators Uneven development Health and wealth Trade Globalisation Economic activities Top-down and bottom-u development Aid Fairtrade	op? Ch Mi Bri Re ge	rban and Ru nvironments hanges in re licro-econor rownfield vs egeneration entrification	s tail nies greenfield and	Living in the UK Today Trade Diversity Unequal Development Decline and Growth Regeneration		People of the Planet Global Atmospheric Circulation Extreme World Climate Tropical Storms El Nino and La Nina			Changing Places Coastal Systems			
												-		
Summer 1	Hot Deserts Characteristics of deserts Location of deserts Climate of deserts Desert ecosystems and adaptation Geomorphic processes Desert landforms Case study - Dubai Desertification	Case study - Crime in		Northampton History of Northampton Northampton's function Urban models How has Northampton changed over time? Sense of place Perception of place Economic landscape of Northampton The challenges Northampton faces		Living in the UK Today Airmasses, climate and extreme weather Case Study – The Somerset Floods Farming and Fishing		People of the Planet Causes and consequences of climate change Australia's Big Dry Sea level rise and its' impacts Revision			Non Exa			
	Weather and Climate	Going Green	NE	EA/Skills		Living in th	e LIK Toda	N N	Exan	ns			Non Exa	minatic
Summer 2	Weather and climatePlasticsWeather forecastingLight pollutionCloudsEcotourismOceansDoceansTypes of rainfallOceansAir pressureEnvironmental quality surveyHow can we measureRecyclingWeather?BiodiversityFactors affecting climateFood production –Climatic regionsShould we all becomeExtreme weather eventsInsect farmsContainerisationWater security		Pro Int Da Re urvey Da Da Co	Process of enquiry Introduction Data collection methods Recording results Data presentation methods Data analysis Conclusion Evaluation		Living in the UK Today Energy sources in the UK The UK's energy mix Windfarms and Fracking								

es			Revision		
ns and	Land	scapes			
ion As	sessr	nent	Revision		
ion As	sessr	nent	Exams		